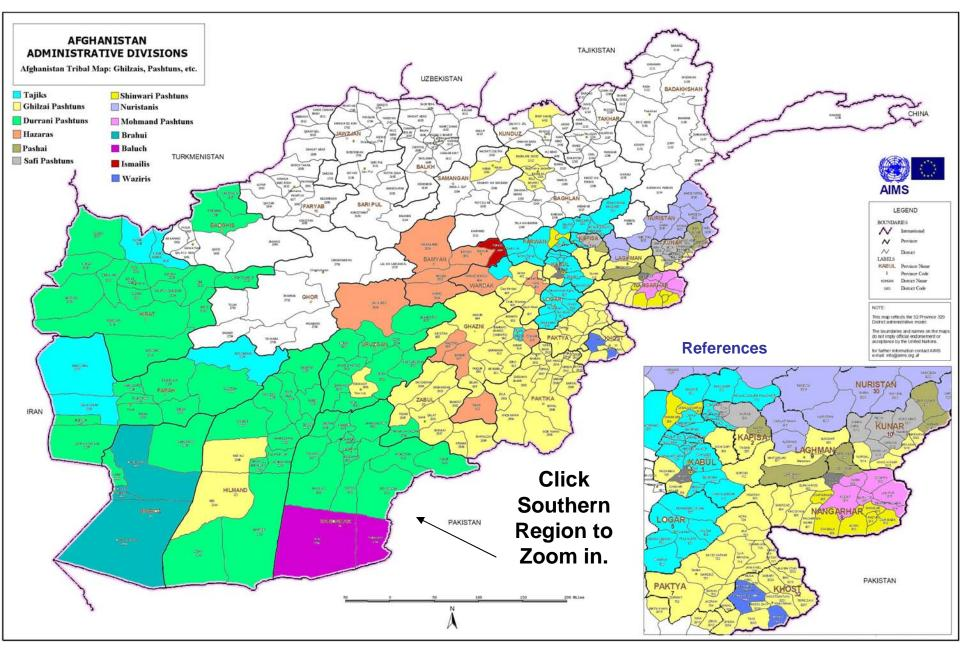
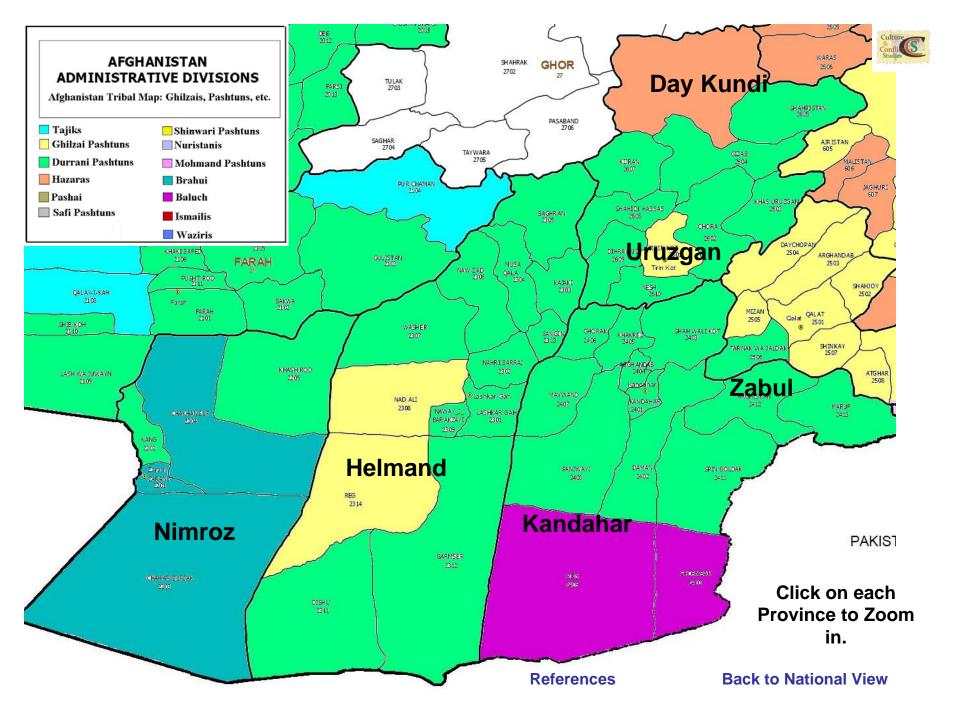
#### **Program for Culture & Conflict Studies**

www.nps.edu/programs/ccs

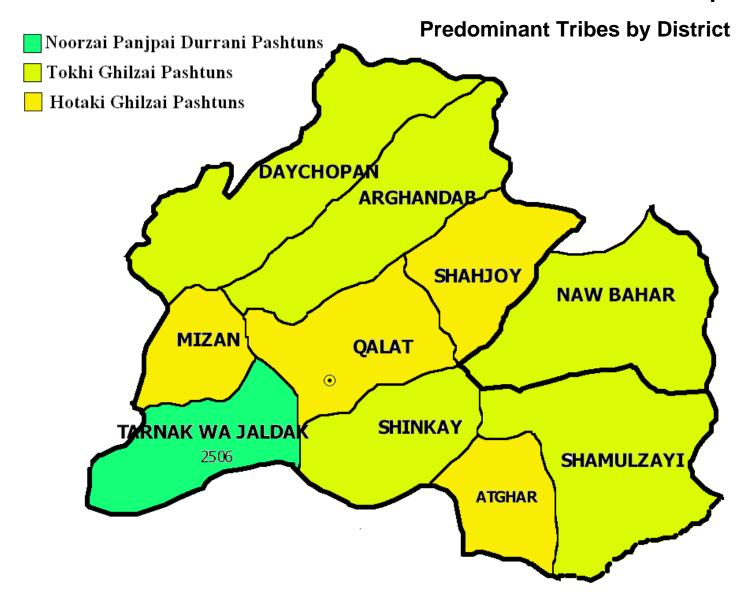






## **Zabul Province Tribal Map**

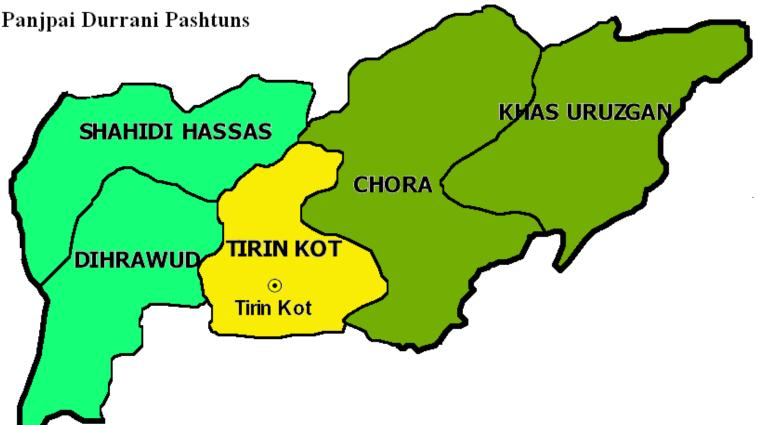




## **Uruzgan Province Tribal Map**

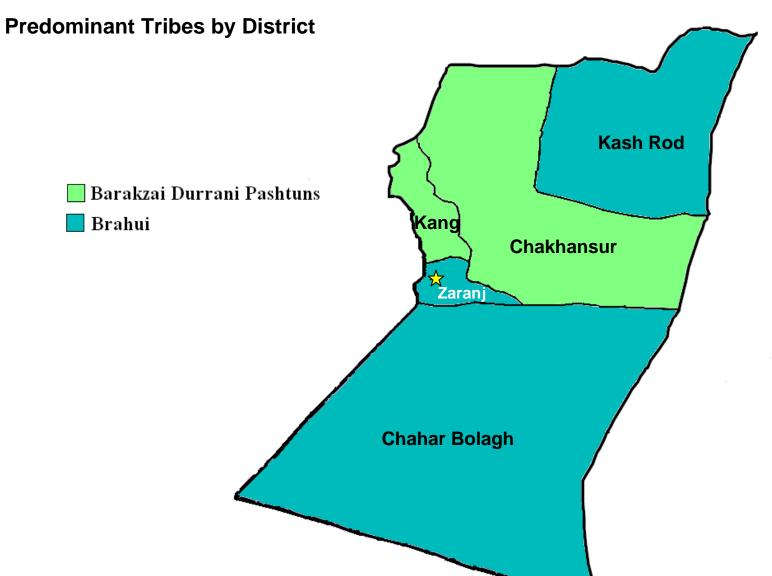
#### **Predominant Tribes by District**

- Hotaki Ghilzai Pashtuns
- Achekzai Durrani Pashtuns
- Noorzai Panjpai Durrani Pashtuns



# **Nimroz Province Tribal Map**

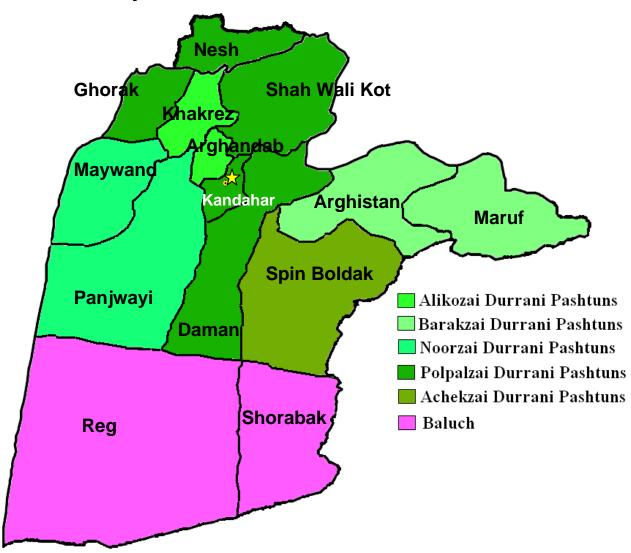


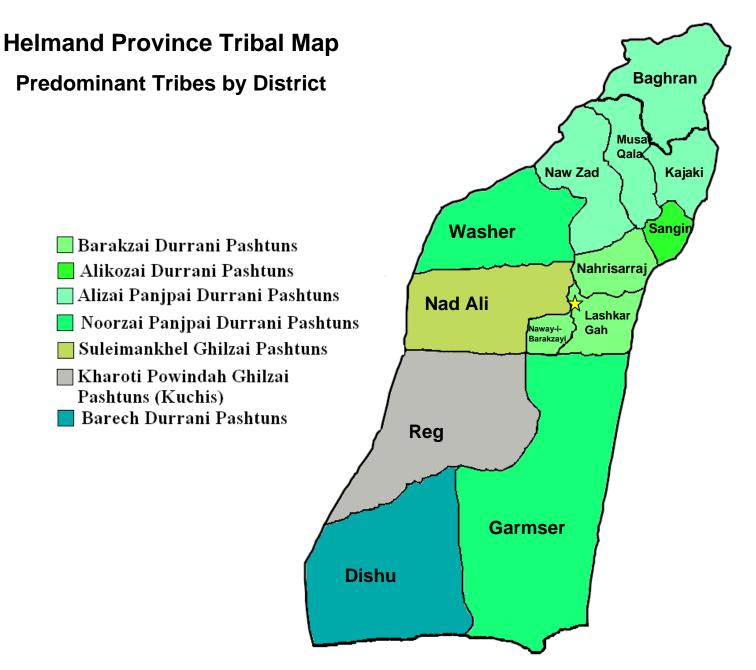


## **Kandarhar Province Tribal Map**



#### **Predominant Tribes by District**

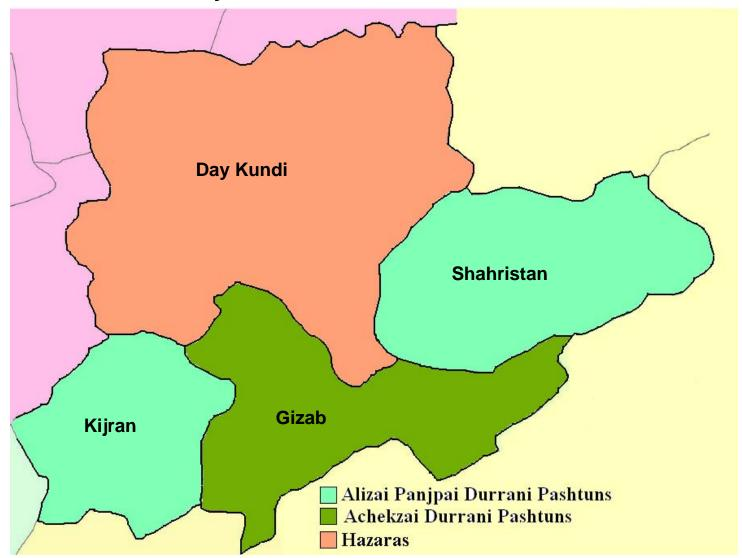




# **Day Kundi Province Tribal Map**



#### **Predominant Tribes by District**



# References

- Afghanistan Information Management Services (AIMS).
- Adamec, Ludwig W. *Kabul and Southeast Afghanistan Historical and Political Gazetteer of Afghanistan*. Vol. 6. Akademische Druck u. Verlagsanstalt Graz, Austria. 1985.
- Taebi, Abdul Latif. Pashtun Tribes (Pashtani gabile), Afghanistan Academy of Sciences. International Center for Pashto Studies, Kabul. 1991.
- Giustozzi, Antonio and Noor Allah. *Tribes and Warlords in Southern Afghanistan 1980-2005*. Crisis States Research Cente LSE Working Paper No. 7
- Afghanistan Tribal Liaison Office Reports for RC South
- UK Task Force Helmand Tribal Reports.
- Canadian Task Force Kandahar Tribal Reports
- US Department of State Provincial Reconstruction Team Field Reports.